Interstate Business Park

Commercial Lots - For Sale



Central Alabama Electric Cooperative

3

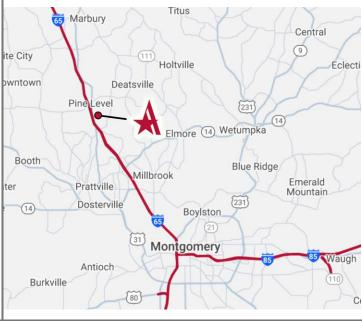
15 Individual lots 0.46-1.37 20

Jesse Semuel Huntielvel

1 mile to 5

103 JESSE SAMUEL HUNT BLVD. Prattville, AL 36066

Total Site Area	12 acres
Number of Lots	15 lots
Lot Area Range	0.46-1.37 acres
Est. Building Area Range	3,000-7,500 sf



HIGHLIGHTS

- + Less than 1 mile to I-65 Exit 186
- + Build-Ready lots for sale in Class A business park
- + Utilities and access already in place
- + Highway 31 frontage lots available
- + Signage opportunities available
- + Open your next River Region location on the primary corridor in the rapidly growing Pine Level

KEY DISTANCES

Prattville, AL	6 miles
Millbrook, AL	7 miles
Montgomery, AL	15 miles
Wetumpka, AL	18 miles
Clanton, AL	20 miles

DISTANCE

Jake Whaley, CCIM

jakewhaley@allsouthcorp.com (334) 358-0047

Joe Turner, CCIM joeturner@allsouthcorp.com (334) 399-2155

No warranty, guarantee, or representation is made to the accurary or completeness of the information contined herein.

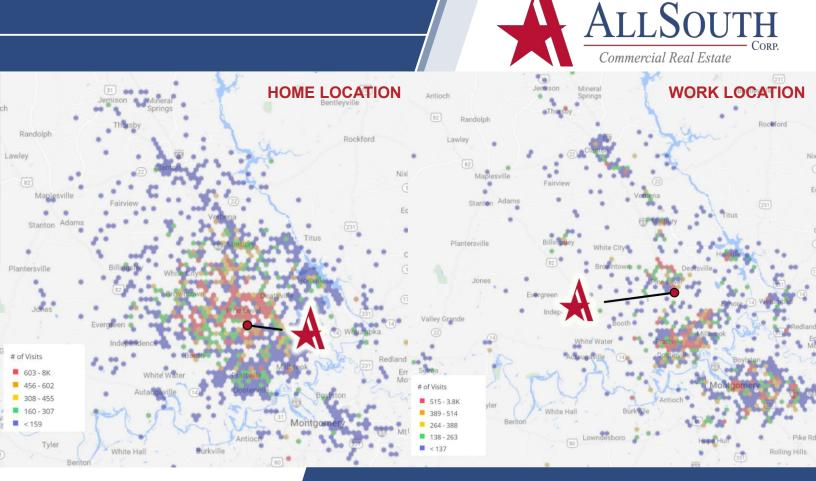
Interstate Business Park

Commercial Lots - For Sale

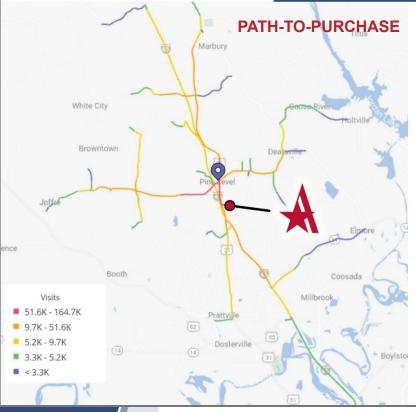








CELL PHONE STUDY



STUDY BACKGROUND

In 2023, AllSouth obtained a PlacerAl study on Pine Level's Piggly Wiggly shoppers. The study used individual cell phone data to identify shoppers' common locations 1) during the day, 2) during the night, and 3) immediately before arriving at the Piggly Wiggly. The study was used to show the store's reach beyond its presumed trade area.

STUDY INSIGHTS

- + Pine Level draws visitors from the greater River Region
- + Pine Level is already integrated into River Region residents' normal routine
- + Most Piggly Wiggly shoppers pass Interstate Business Park on their way

WHY IT MATTERS

The Park is an ideal location for financial, medical, and professional services targeting the River Region.

AllSouth Corporation | Commercial Real Estate | (334) 358-0047 No warranty, guarantee, or representation is made to the accurary or completeness of the information contined herein.

Interstate Business Park



104

[{

2022 KEY DEMOGRAPHICS

Total Population	21,308
5-Year Projection	22,150
Total Households	6,294
5-Year Projection	6,595
Median Household Income	\$62,192
Unemployment Rate	1.68%

SANITARY SEWER: A GROWTH CATALYST

Autauga County is installing new sanitary sewer infrastructure that will promote new development in the area. Commercial development at Exit 186 has previously been hindered due to the unavailability of sanitary sewer service (particularly the fast food and the hospitality industries). Single family and multi-family residential developments often require sanitary sewer service to increase lot/unit density. At the end of 2023, sewer service will be available for both residential and commercial development, and growth will follow close behind.

SCHOOLS

Pine Level Elementary and Marbury High Schools are two of the newest and most desirable schools in the Autauga County school system.

Jake Whaley, CCIM

Keyboard shortcuts

Libert

DOLLAR GENERAL

Neighborhoods

Schools

Pine Level **Community Center**

jakewhaley@allsouthcorp.com (334) 358-0047

Joe Turner, CCIM joeturner@allsouthcorp.com (334) 399-2155

Terms of Use

No warranty, guarantee, or representation is made to the accurary or completeness of the information contined herein.

Map data ©2021

Interstate

EXIT 186

White Cloud

& Northpoint

85 lots

65

31

Pullauga County 85

2 Top-Tier Schools

New Sewer Service

610 Lots

Alpha Springs Rd

Laurel Hills

120 lots

Business Park